ST. TAMMANY PARISH COUNCIL

ORDINANCE

ORDINANCE CALENDAR NO: 4691 ORDINANCE COUNCIL SERIES NO:

COUNCIL SPONSOR: GOULD/DAVIS PROVIDED BY: PLANNING

INTRODUCED BY: BURKHALTER SECONDED BY: STEFANCIK

ON THE 1 DAY OF DECEMBER , 2011

AN ORDINANCE AMENDING THE OFFICIAL ZONING MAP OF ST. TAMMANY PARISH, LA, TO RECLASSIFY A CERTAIN PARCEL OF LAND LOCATED ON THE WEST SIDE OF US HIGHWAY 11, SOUTH OF LONE OAK DRIVE, BEING 63353 HIGHWAY 11, ST. JOE, AND WHICH PROPERTY COMPRISES A TOTAL 0.34 ACRE OF LAND MORE OR LESS, FROM ITS PRESENT A4-A (SINGLE FAMILY RESIDENTIAL DISTRICT) TO A MD-1 (MEDICAL RESIDENTIAL DISTRICT). (WARD 8, DISTRICT 14) (ZC11-11-089)

WHEREAS, the Zoning Commission of the Parish of St. Tammany after hearing in accordance with law, <u>Case No. ZC11-11-089</u>, has recommended to the Council of the Parish of St. Tammany, Louisiana, that the zoning classification of the above referenced area be changed from its present A4-A (single Family Residential District) to a MD-1 (Medical Residential District) see Exhibit "A" for complete boundaries; and

WHEREAS, the St. Tammany Parish Council has held its public hearing in accordance with law; and

WHEREAS, the St. Tammany Parish Council has found it necessary for the purpose of protecting the public health, safety and general welfare, to designate the above described property as MD-1 (Medical Residential District).

THE PARISH OF ST. TAMMANY HEREBY ORDAINS, in regular session convened that:

SECTION I: The zoning classification of the above described property is hereby changed from its present A4-A (single Family Residential District) to a MD-1 (Medical Residential District).

SECTION II: The official zoning map of the Parish of St. Tammany shall be and is hereby amended to incorporate the zoning reclassification specified in Section I hereof.

REPEAL: All ordinances or parts of Ordinances in conflict herewith are hereby repealed.

SEVERABILITY: If any provision of this Ordinance shall be held to be invalid, such invalidity shall not affect other provisions herein which can be given effect without the invalid provision and to this end the provisions of this Ordinance are hereby declared to be severable.

EFFECTIVE DATE: This Ordinance shall become effective fifteen (15) days after adoption.

[REMAINDER OF PAGE INTENTIONALLY LEFT BLANK]

MOVED FOR ADOPTION BY:	SECONDED BY:
WHEREUPON THIS ORDINANCE W FOLLOWING:	AS SUBMITTED TO A VOTE AND RESULTED IN THE
YEAS:	
NAYS:	
ABSTAIN:	
ABSENT:	
	D DULY ADOPTED AT A REGULAR MEETING OF THE DF <u>JANUARY</u> , <u>2012</u> ; AND BECOMES ORDINANCE
	MARTIN W. GOULD, JR., COUNCIL CHAIRMAN
ATTEST:	
THERESA L. FORD, COUNCIL CLERK	
	PATRICIA P. BRISTER, PARISH PRESIDENT
Published Introduction: NOVEMBER 24	, <u>2011</u>
Published Adoption:, 2012	
Delivered to Parish President:,	<u>2012</u> at
Returned to Council Clerk:, 20	012 at

EXHIBIT "A"

ZC11-11-089

A certain lot or parcel of ground, together with all the buildings and improvements thereon, and all the rights, ways, privileges, servitudes, appurtenances and advantages thereunto belonging or in anywise appertaining, situated in the Southeast Quarter of the Northeast Quarter of Sections 14, Township 8 South, Range 14 East, in the Parish of St Tammany, State of Louisiana, and being more fully described as follows, to-wit:

From the section corner common to Sections 11, 12, 13 and 14 of said Township and Range, go South 0 degrees, 30 minutes East, a distance of 1990.8 feet to the Point of Beginning. Thence continue South 0 degrees 30 minutes East a distance of 105.20 feet to a point; thence go North 87 degrees, 21 minutes, 19 seconds West, a distance of 148.72 feet to a point; thence go North 0 degrees, 30 minutes West a distance 97.95 feet to a point; thence go East a distance of 148.5 feet back to the Point of Beginning.

All in accordance with a survey by J.V. Burkes, Survey No. 6826, dated December 9, 1970 which is on file in the office of the Clerk of Court for St. Tammany Parish, Louisiana, attached to act recorded in COB 600, folio 379.

CASE NO.:

ZC11-11-089

PETITIONER:

Glenda Bennett

OWNER:

Marvin & Glenda Bennett

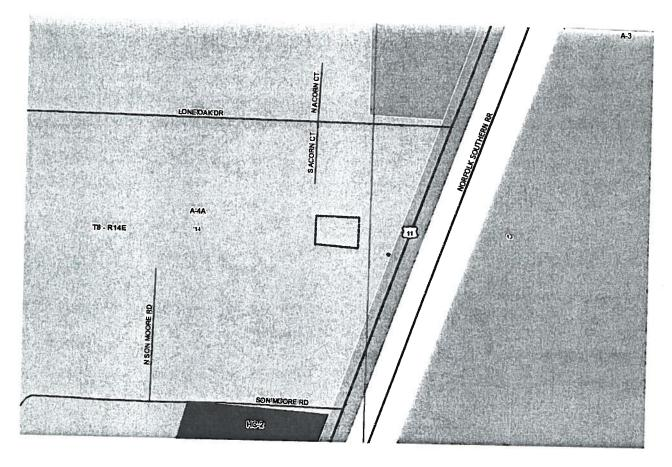
REQUESTED CHANGE: From A4-A (single Family Residential District) to MD-1 (Medical Residential District0

LOCATION:

Parcel located on the west side of US Highway 11, south of Lone Oak Drive, being 63353 Highway 11, St. Joe; S14,T8S,R14E; Ward 8, District 14

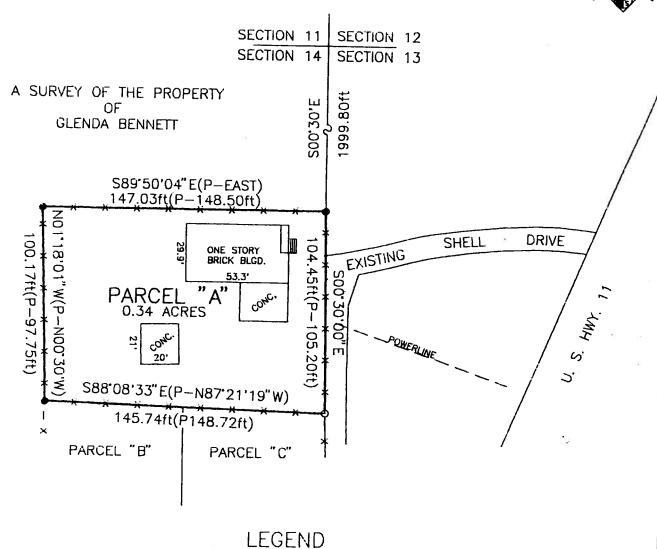
SIZE:

0.34 acre




ZC11-11-089





Reference 1) SURVEY BY J. V. BURKES, LAND SURVEYOR, FOR MR. AND MRS. HENRY NICKOLAS, DATED DEC. 9, 1970.SAID PLAT WAS USED AS THE BASIS OF BEARINGS, SECTION TIE AND PLAT(P)CALLS SHOWN.

1/2"IRON PIPE FOUNDMETAL FENCE POST



A SURVEY OF A PORTION OF GROUND SITUATED IN SECTION 14, TOWNSHIP 8 SOUTH, RANGE 14 EAST, ST. TAMMANY PARISH, LOUISIANA.

D & S SURVEYORS, INC. PROFESSIONAL LAND SURVEYORS 2401 N. HWY. 190, SUITE 203, COVINGTON, LOUISIANA 70433 OFFICE(985)892-2847~FAX(985)892-2806

JOB NO. DRAWN DATE FEB. 18,2011

CHECKED SCALE 1"=50'

DRAWN DATE SHEET NO.

SCALE 1 OF 1